

Training Workshop on Transition to Register-based Approaches for Population and Housing Censuses

Ankara, Türkiye 12-15 June 2023

Kyrgyz Republic

Ms. Rimma Chynybaeva, Head of Statistical Censuses and Geographic Information Systems Department, National Statistical Committee of the Kyrgyz Republic

Mr. Ularbek Turdukeev, Senior programmer State enterprise Infocom

Kyrgyz Republic

- ➤ It borders Kazakhstan, Uzbekistan, Tajikistan, and China.
- ➤ In terms of territory, the country ranks 85th in the world (199,951 km²) and 7th among the CIS countries.
- The capital city is Bishkek, which is also the most populous city in the country.



Population of Kyrgyzstan in 1897-2022

(thousands of people).

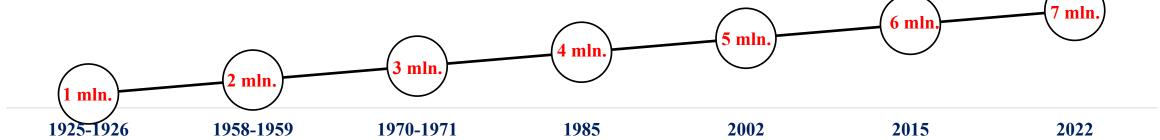


On the territory of modern Kyrgyzstan, population censuses have been conducted:

- As part of the Russian Empire: 1897,
- The Soviet population censuses: 1920г., 1926г., 1937г., 1939г., 1959г., 1970г., 1979г., 1989г.
- **The National:** 1999г., 2009г., 2022г.



Periods when the population of Kyrgyzstan reached the next millionth resident.



The 4 millionth resident.

Kanykei Kaiypova, May 27, 1985.

The 5 millionth resident.



Tynchtykbek Kuramaev, August 27, 2002.

The 6 millionth resident.



Aylin Kozhosheva, November 25, 2015.



The 7 millionth resident.

Zhakshylyk, October 19, 2022.

After 17 years

After 13 years

After 5 years



Population and Housing Census of the Kyrgyz Republic 2022.



- Through electronic surveys using personal mobile phones of enumerators.
- Conducted in 2 stages:
 - ✓ During the period from March 25th to April 3rd, 2022
 - ✓ In certain areas of the republic, the census was conducted from April 23rd to May 2nd, 2022
- Approximately 28,000 census enumerators were involved.
- The population is enumerated based on their usual place of residence.
- The census included the enumeration of citizens of the Kyrgyz Republic, foreign citizens, and stateless individuals who were permanently or usually residing or temporarily present on the territory of the Kyrgyz Republic, as well as those temporarily absent at the time of the population count.

Distribution: Official page on the National Statistical Committee's website (https://elkattoo.stat.kg), Facebook (https://www.facebook.com/elkattoo/), Instagram

(https://www.instagram.com/elkattoo.kg/), Telegram (https://t.me/elkattoo2022), Geoportal.



The use of geospatial information in the population and housing census.



Переписные листы (у2)

Задача с единственным

41702215820000000

Переписные листы (у2).

Задача е одинетвенным

41702215820000000

Переписные листы (v2)

Задача с единственным

41702215820000000

интервыю

интервыю

Логин интервыковра: Регеріs120

Логич интересновре: Perepis120

Логин интервановря: Регерія120

19:17

#42953

Key FX COATE:

#43103

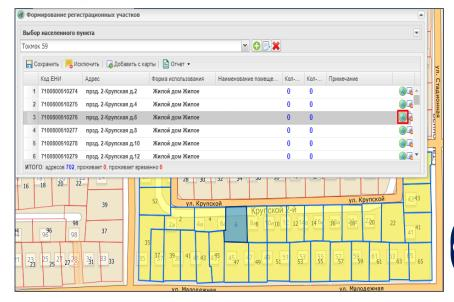
Kog FX COATE: Номер переписного ... 1

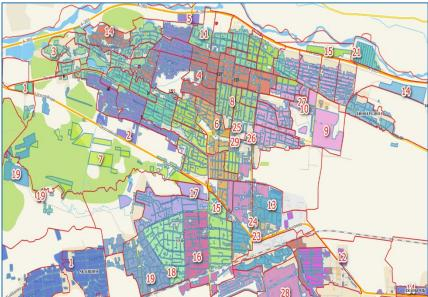
#43253

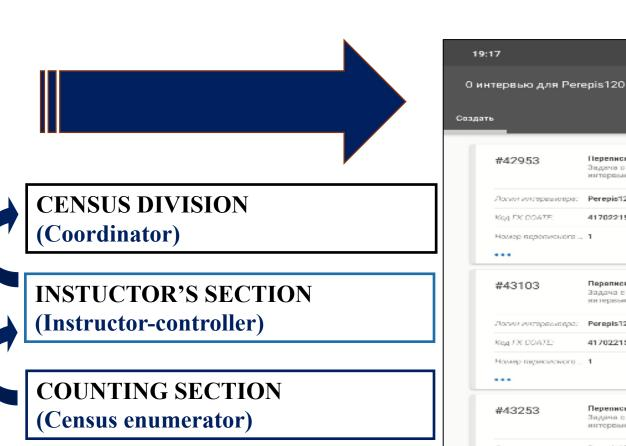
Kog JK COATE:

Номер переписного ... 1

Номер переписного... 1







The use of administrative data.

THE MAIN DIGITAL PLATFORMS.



AIS "ZAGS" (registry office)

2015

Year of launch



AIS "ASB" (system of banking)

2016

Year of launch

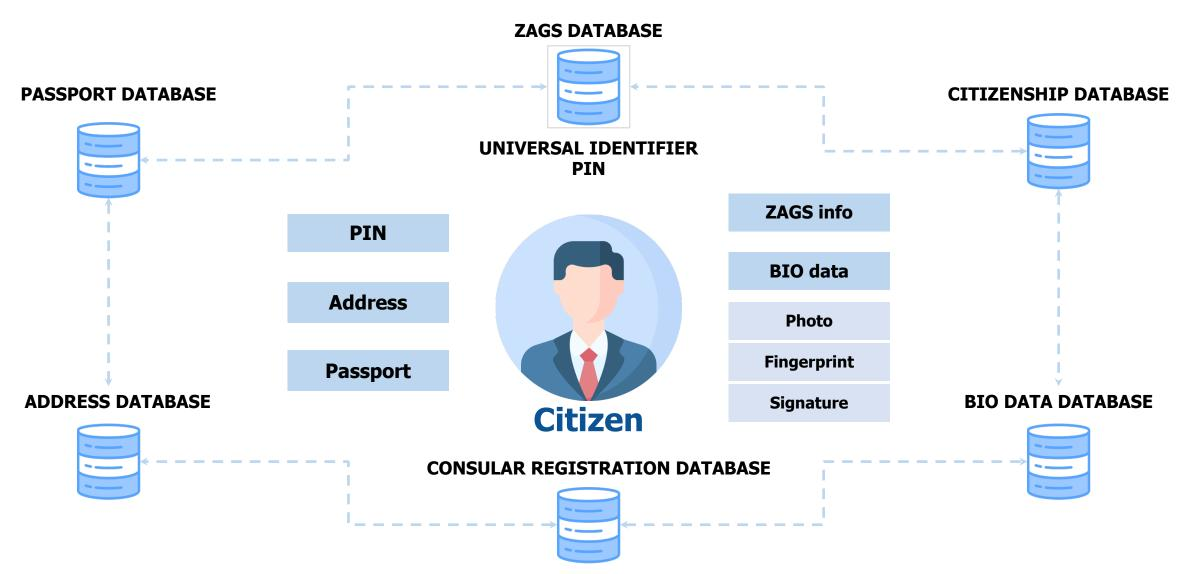


AIS "PASSPORT"

2004

Year of launch

THE MODEL OF FUNCTIONING OF THE UNIFIED STATE REGISTER OF REAL ESTATE (EGRN)



AIS "ZAGS" (Registry office)



General Statistics (12.05.2023)

- Births
 - Male 1 026 616
 - Female 973 310
- Marriages 356 953
- Divorces 83 832
- Deaths
 - Male 135 503
 - Female 108 767
- Adoption 5 062
- Establishment 136 473
- Change of name 217 554

Problems

The Law of the Kyrgyz Republic "On Official Statistics" Article 19. Census 2. The census, depending on its methodology and type, is conducted with documentary confirmation (agricultural census) or without documentary confirmation.

Solution



The main objectives of creating the system are:

- •Automation of the process of generating the economic book and the village council's passport using new technologies.
- •Accounting and control of internal migration of the population.
- •Streamlining business processes and ensuring the generation of up-to-date data.
- •Integration with departmental information systems through the E-Government Interoperability Framework (SMEV) "Tunduk."
- •Automatic generation of statistics and reports for monitoring and analysis of the provided public services.

Thank you

Чоң рахмат

